

Abundant rainfall in summer

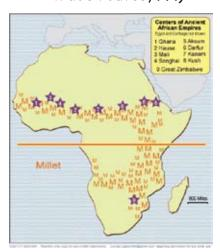
These maps and map combinations come from a file called BI5 Africa clickable miniAtlas

Other map layers in this clickable file include cheetahs, chimpanzees, rivers, highlands, slave trade routes, colonial claims, languages, and a satellite image.

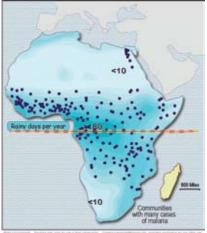


Winter rain and wildfires

Grain crops and ancient capitals (for perspective, add rain, malaria, trade routes, . . .)



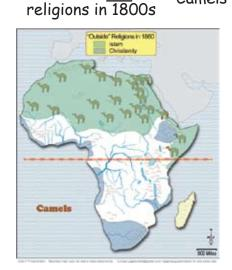
Sample maps and map combinations

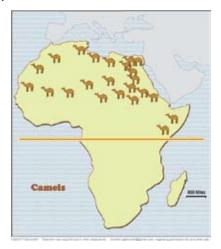


Rainy days and malaria Ecoregions (without key)

from the Big Idea package developed by the Michigan Geographic Alliance

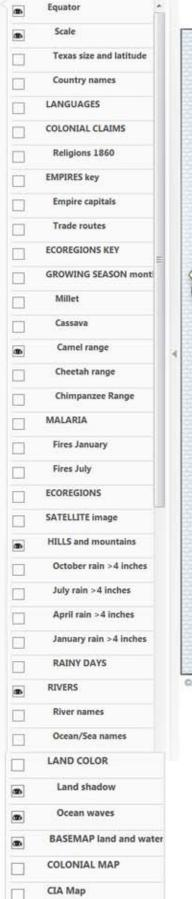
Camels and Camels





Clickable "mini-atlases" for 10 world regions can be downloaded from www.OurSpatialBrains.com







©2017 P Gersmehl Teachers may copy for use in their classrooms. Contact pgersmehl@gmail.com regarding permission for any